Submission ID: MyCityCouncil\_SD\_0526202443\_Atherton\_1

Plan name: Atherton\_1

District type: City Council District

Starting Map: blank\_map

General comments: These districts were constructed in a clockwise fashion, starting with Downtown / North (North Hayward, Downtown, Upper B Street, Burbank); to the Hayward Hills (Mission-Foothill, Hayward Highlands, Mission-Garin); to South Hayward (Fairway Park, Tennyson-Alquire); to Eden (Eden Shores, Glen Eden, Mt. Eden); to Northwest Hayward (Southgate, Longwood-Winton-Grove, Santa Clara); and finishing with the Triangle (Jackson Triangle, Whitman-Mocine. Harder-Tennyson). All districts are within 5 percent of the ideal size, and four of the six districts are within 1 percent of ideal district size. This plan would have two Asian plurality districts (Hills, Eden); and four Latino plurality districts (Downtown, South, Triangle, Northwest).

Submitted by: Chuck Purvis

Compliance check:

- Contiguity: N

- Total population % deviation: N

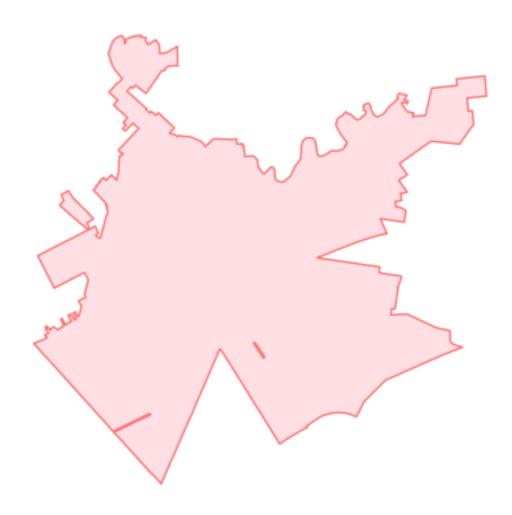
- Assignment: N

I acknowledge that my District map and description will be sent to the City Council: Y

District name	% Deviation	Comments
Hills	-2.1	
Northwest	-0.34	
Eden	-0.21	
Downtown North	0.36	
South	1.07	
Triangle	0.86	

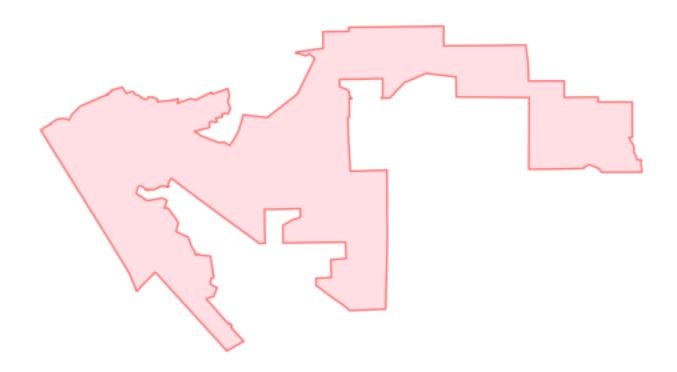
District name: Downtown North

% Deviation: 0.36



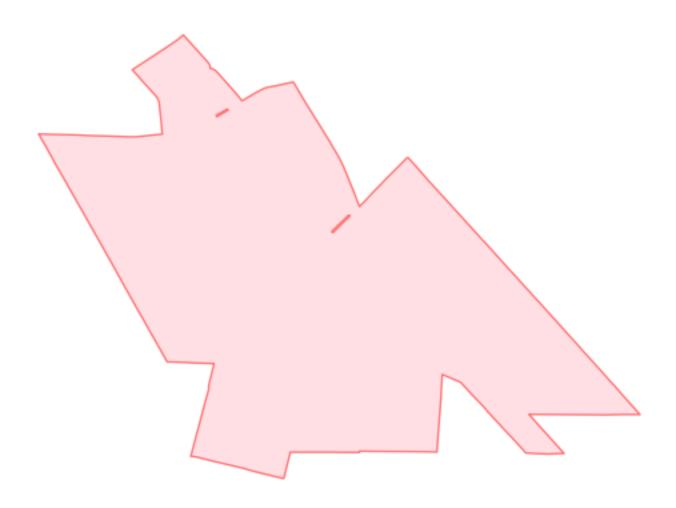
District name: Hills

% Deviation : -2.1



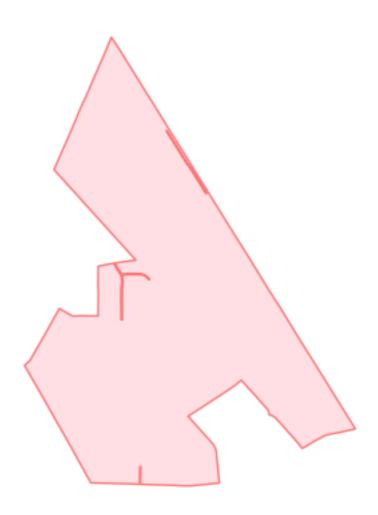
District name : South

% Deviation: 1.07



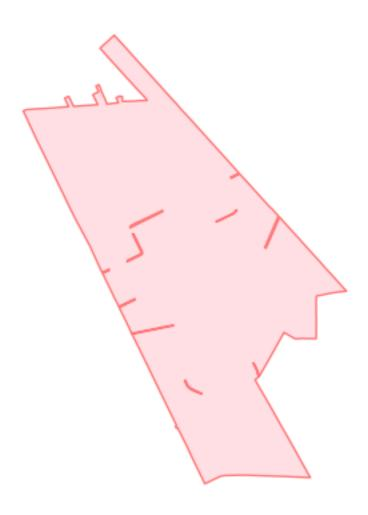
District name : Triangle

% Deviation: 0.86



District name: Northwest

% Deviation : -0.34



District name: Eden

% Deviation : -0.21

